

## \* OWNER'S CERTIFICATION \*

# STATE OF TEXAS §

## COUNTY OF TARRANT §

WHEREAS INTEGRATED FM1938 HOLDINGS, LP and BOMAC DAVIS INVESTMENTS, LLC are the sole where is the control of the control (D.P.R.T.C.T.) said 16.8313 acre tract of land also being all of TRACT 2, BRENTWOOD ESTATES, being an Addition to the said City and State, according to the plat thereof filed for record in Volume 388-97, Page 31, Plat Records, Tarrant County, Texas (P.R.T.C.T.), said 16.8313 acre tract of land also being all of LOT 9R and LOT 10, BLOCK 1, D.J. ANDERSON ADDITION, being an Addition to the said City and State, according to the plat thereof filed for record in Tarrant County Clerk's Instrument No. D214062520, O.P.R.T.C.T., said Lot 9R and Lot 10 being a portion of the same tracts of land conveyed to BOMAC DAVIS INVESTMENTS, LLC, by the deeds thereof filed for record in Tarrant County Clerk's Instrument No. D213223808 and D213223809, O.P.R.T.C.T., said 16.8313 acre tract of land being more particularly described by metes and bounds as follows:

BEGINNING at a 5/8 inch iron rod found (Controlling Monument) at the northwest property corner of the said FM1938 Holdings tract, same being on the south line of Block C, The Lakes Addition, being an Addition to the City of Keller, Tarrant County, Texas, according to the plat thereof filed for record in Tarrant County Clerk's Instrument No. D214170710, O.P.R.T.C.T.;

THENCE North 88°12'02" East, along the south line of said Block C. a distance of 187.71 feet to a 5/8 Inch iron rod with an aluminum cap stamped "MLA 4873" found at the southeast block corner of soil inch iron rod with an aluminum cap stamped "MLA 4873" found at the southeast block corner of soil Block C, same being the southwest block corner of Block A, CMPA Addition, being an Addition to the City of Keller, Tarrant County, Texas, according to the plat thereof filed for record in Cabinet A, Slide City of Keller, Tarra 9552, (P.R.T.C.T.);

THENCE North 89°24'19" East, along the south line of said Block A, at a distance of 384.98 feet passing the most southerly southeast block corner of said Block A, same being the southwest property corner of a called 0.3242 acre tract of land conveyed to Ricky Riggs and Glynda Riggs, by deed thereof filed for record in Volume 8673, Page 1789, Deed Records, Tarrant County, Texas (D.R.T.C.T.), and continuing along the south property line of the said 0.3242 acre tract, at a distance of 519.61 feet passing the southeast property corner of the said 0.3242 acre tract, same being the southwest property corner of southeast property corner of the said 0.3242 aree tract, same being the southwest property corner of that certain tract of land conveyed to Ricky Riggs, by deed thereof filed for record in Volume 12362, Page 764, D.R.T.C.T., and continuing along the south property line of the said Riggs tract, at a distance of 729.15 feet passing the southeast property corner of the said Riggs tract, same being the southwest property corner of that certain tract of land conveyed to Emmett Riggs and Ella Riggs, by deed thereof filed for record in Volume 3534, Page 424, D.R.T.C.T., and continuing along the south property line of the said Emmett and Ella Rsigs tact, in all a total distance of 918.33 feet to a 5/8 inch iron rod with a cap stamped "WIER" found at the southeast property corner of the said Emmett and Ella Riggs tact, same being the northeast property corner of the said FM1938 Holdings tract, and being on the west right-of-way line of Davis Boulevard (being a 120 feet wide controlled access state highway right-of-way), said iron rod found being at the beginning of a non-tangent curve to the right having a radius of 2.804.83 feet:

THENCE along the east property line of the said FM1938 Holdings tract and along the said west right-of-way line, with said curve to the right, an arc length of 643.16 feet, and across a chord which bears South 27'12'32" West, a chord length of 641.75 feet to a 5/8 inch iron rod with a cap stamped SPOONER 5922" set (hereinafter referred to as an iron rod set) at a southeast property corner of the said FM1938 Holdings tract;

THENCE South 33'45'44" West, continuing along the said east property line and the said west right-of-way line, a distance of 85.10 feet to an iron rod set at the southeast property corner of the said FM1938 Holdings tract, said iron rod set also being at the northeast property corner of a right-of-way dedication, as shown on the plat thereof filed for record in T.C.C.I. No. D213223698, O.P.R.T.C.T.:

THENCE South 88°05'07" West along the south property line of the said EM1938 Holdings tract and along the north property line of the said right-of-way dedication, a distance of 11.56 feet, to the northeast lot corner of said Lot 10, Block 1, D.J. Anderson Addition (T.C.C.I. No. D214062520);

THENCE South 33°56'55" West, along the southeast lot line of said Lot 10 and along the northwest right-of-way line of said Davis Boulevard, 117.98 feet to a 1/2" iron rod with illegible cap found at the south lot corner of said Lot 10, said iron rod found being the east lot corner of Lot 8R, Block 1 of said D.J. Anderson Addition (T.C.C.I.NO. D214062520);

THENCE North 56°03'04" West, departing the said right-of-way line and along the common lot line of said Lot 10 and Lot 8R, a distance of 163.20 to a 1/2" iron rod with cap stamped "RPLS 1980" found at the west lot corner of said Lot 10, same being the most easterly north lot corner of said Lot 8R and further being on the south property line of the said FM1938 Holdings tract;

THENCE South 88°05'07" West, along the south property line of the said FM1938 Holdings tract and along the north lot line of the said Lot 8R, a distance of 107.10 feet, to a 3/4" iron rod found the most northerly northwest lot corner of said Lot 8R, same being the east lot corner of said Lot 9R, Block 1, D.J. Anderson Addition

THENCE South 33°56'55" West, along the common lot line of said Lot 9R and said Lot 8R, a distance of 87.25 feet to an iron rod set at a southeast lot corner of said Lot 9R, same being the west lot corner of Lot 88, and being on the northeast lot line of Lot 7R, Block 1, of said D.J. Anderson Addition (T.C.C.I. No. D214062520

THENCE along the common lot line of said Lots 8R and Lot 7R the following courses and distances

North 56°03'05" West, a distance of 30.00 feet to an iron rod set;

South 33°56'55" West, a distance of 150.00 feet to a 1/2 inch iron rod with a cap stamped "JPH" found (Controlling Monur

South 56°03'05" Fast, a distance of 45.00 feet to a 1/2 inch iron rod with a cap stamped "TXHS" found at an souril so us set as in a base of a source to a J2 inter info it owning tags sample of IAS' isource as east lot corner of said Lot 9R, same being on the southwest to line of said Lot 7R, and being the north lot corner of Lot 6, Block 1, D.I. Anderson Addition, being an Addition to the said City and State, according the the plat thereof field of records in Tarrant County Clerk's Instrument No. D21322698, D.R.R.T.C.T.);

THENCE South 33\*56'55" West along a southeast lot line of said Lot 98 and along the porthwest lot line of said HENCE South 3: 56:55 West, along a southeast lot line or said Lot wand along the northwest lot line of south Lot for a distance of 150.00 feet to a 1/2 inch in rod with a cap stamped "TNFN" found at a south lot corner of said Lot 9R, same being the west lot corner of said Lot 6, and being on the northeast lot line of Lot 5, Block 1, of said D.J. Anderson Addition (T.C.C.I. No. 2213223698);

THENCE along the common lot line of said Lots 9R and Lot 5 the following courses and distances:

North 56°03'05" West, a distance of 95.35 feet to an iron rod set;

South 33'56'55'' West, a distance of 276.35 feet to an iron rod set at the most southerly lot corner of said Lot 9R, same being a west lot corner of said Lot 5, and being on the east line of Block 1, Steeple Ridge, being an Addition to the said City and State, according to the plat Hereof filed for record in Cabinet A, Slide 873, P.R.T.C.T.:

THENCE North 00'30'58" West, along the west lot line of said Lot 9R and along the said east line of Block 1, Steeple Ridge, a distance of 176.63 feet to an iron rod set at a west lot corner of said Lot 9R;

THENCE North 00'28'40" West, continuing along the said west lot line and along the east Block line of said Block 1, Steeple Ridge, at a distance of 65.74 feet passing the northeast block corner of said Block 1, Steeple Ridge, same being the southeast block corner of Block 1, Steeple Ridge, being an Addition to the said City and State, according to the plat thereof filed for record in Cabinet A, Side 1051, P.R.T.C.T., and continuing along the said east Block line of said Block 1, Steeple Ridge (Cabinet A, Side 1051), in all a total distance of 314.24 feet to the northwest lot corner of said Lot 9R, same being the southwest property corner of the afore said FM1938 Holdings tract;

THENCE North 00'20'20" West, along the west property line of the said FM1938 Holdings tract and along the said east block line of said Block 1, Steeple Ridge (Cabinet A, Slide 1051), a distance of 651.53 feet to the POINT OF BREINNING

The hereinabove described tract of land contains a computed area of 16.8313 acres (733,175 square feet) of land, more or less.

\* OWNER'S CERTIFICATION \* CONTINUED

### NOW. THEREFORE KNOWN BY ALL MEN THESE PRESENTS:

THAT, WE, INTEGRATED FM1938 HOLDINGS, LP and BOMAC DAVIS INVESTMENTS, LLC, do hereby certify that I am the legal owner of the above described tract of land and do hereby convey to the public for public use, the streets, alleys, rights-of-ways, and any other public areas shown on this plat.

THAT, WE, INTEGRATED FM1938 HOLDINGS, LP and BOMAC DAVIS INVESTMENTS, LLC., do hereby adopt this plat designating the hereinabove described real property as **WATERMERE ON THE PRESERVE**, an Addition to the City of North Richland Hills, Tarrant County, Texas, and do hereby dedicate to the publics' use the streets, alleys, rights-of-way, and any other public areas shown on this plat

| INTEGRATED FM1938 HOLDINGS, LP |                       | BOMAC DAVIS INVESTMENTS, LLC |  |
|--------------------------------|-----------------------|------------------------------|--|
| Date                           | Duly Authorized Agent | Date                         |  |
|                                |                       |                              |  |

Printed Name and Titl

Printed Name and Tit

## STATE OF TEXAS §

## COUNTY OF TARRANT §

BEFORE ME, the undersigned, a Notary Public in and for the said County and State, on this day personally appeared \_\_\_\_\_\_\_, known to me to be the person whose name is subscribed to the foregoing instrument and acknowledged to me that he/she executed the same for the purpose and consideration therein expressed, and in the capacity therein stated.

GIVEN UNDER MY HAND AND SEAL OF OFFICE, on this the \_\_\_\_\_ day of \_\_\_\_ . 2019

Notary Public, State of Texas

## STATE OF TEXAS §

## COUNTY OF TARRANT §

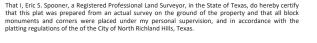
BEFORE ME, the undersigned, a Notary Public in and for the said County and State, on this day personally appeared \_ \_\_\_\_, known to me to be the person whose name is subscribed to the foregoing instrument and acknowledged to me that he/she executed the same for the purpose and consideration therein expressed, and in the capacity therein stated.

GIVEN UNDER MY HAND AND SEAL OF OFFICE, on this the day of 2019

## Notary Public, State of Texas

## STATE OF TEXAS &

## COUNTY OF TARRANT §



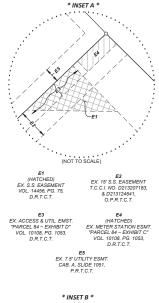
| Eric S. Spooner, RPLS       | D |
|-----------------------------|---|
| Texas Registration No. 5922 |   |
| TBPLS Firm No. 10054900     |   |
|                             |   |

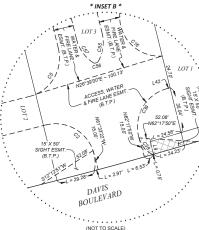
## COUNTY OF TARRANT §

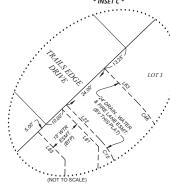
BEFORE ME, the undersigned, a Notary Public in and for the said County and State, on this day personally appeared ERICS. SPOONER, known to me to be the person whose name is subscribed to the foregoing instrument and acknowledged to me that he executed the same for the purpose and consideration therein expressed, and in the capacity therein stated.

GIVEN UNDER MY HAND AND SEAL OF OFFICE, on this the \_\_\_\_\_ day of \_\_\_\_\_, 2019

Notary Public, State of Texas







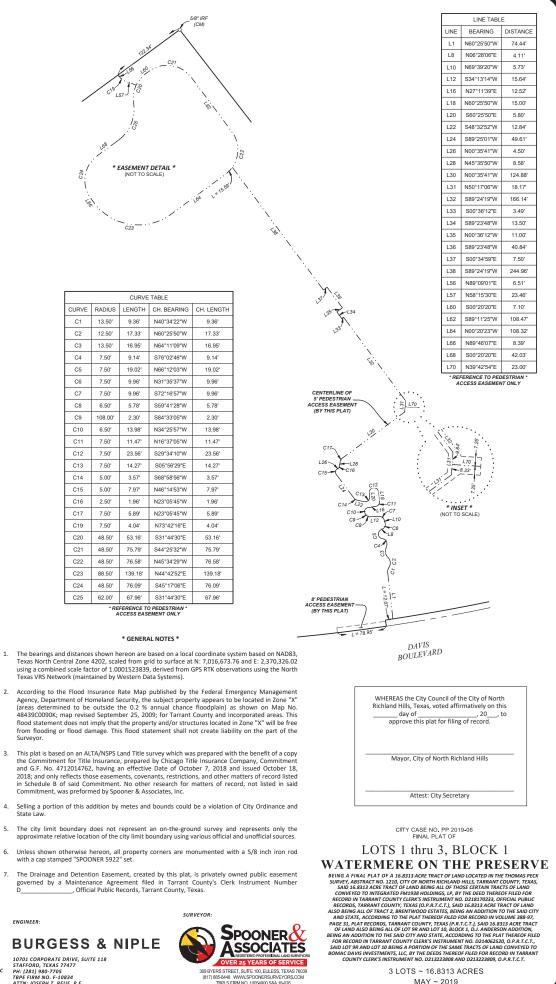
\* INSET C \*

### ENGINEER



NTEGRATED FM 1938 HOLDINGS, L.P INTEGRATED FM 1938 H 3110 W. SOUTHLAKE BL SOUTHLAKE, TX 76092 (817) 742-1851 EXT. 45 ATTN. PAUL MILOSEVICI HLAKE BLVD., STE 120 OWNER

1: (281) 980-7705 TBPE FIRM NO. F-10834 ATTN: JOSEPH T. REUE, P.E.



- Commitment, was preformed by Spooner & Associates, Inc.

- with a cap stamped "SPOONER 5922" set.

BOMAC DAVIS INVESTMENTS, LLC PO BOX 96011 SOUTHLAKE, TX 76092



THIS DOCUMENT IS

**PRELIMINARY** 

FOR REVIEW PURPOSES ONLY

ERIC S. SPOONER, R.P.L.S. July 12, 2019

STATE OF TEXAS §